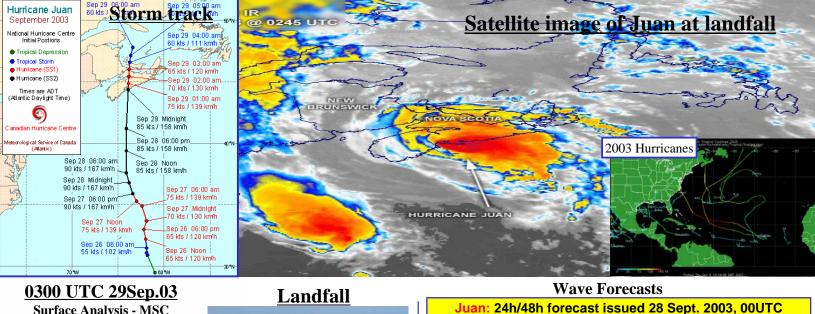


Prototyping fine-resolution operational wave forecasts for the Northwest Atlantic

¹Bash Toulany, ^{1,2}Will Perrie, ^{1,2}Yongcun Hu, ^{1,2}Peter Smith 1. Bedford Institute of Oceanography 2. Dalhousie University

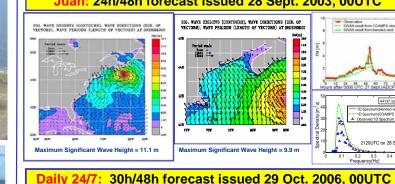
Introduction: In September 2003, Hurricane Juan made landfall in Nova Scotia and cut a swath of destruction across the province in what was the strongest marine storm in the last century. Accurate and timely predictions of the environmental response to extreme weather can mitigate the cost of disaster recovery and obviate the cost of unnecessary preparation - ultimately saving lives, property, and mitigating impacts. Through CFCAS and GoMOOS funding, we implemented a prototypical forecast system for ocean waves that is available to assist forecasters and stakeholders in Atlantic Canada. The architecture produces short-term wave forecasts, incorporates real-time observations, estimates skill, thus provides decision-support tools to users

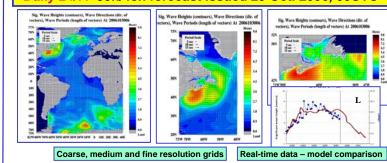


Surface Analysis - MSC

Point Pleasant Park.

Model Grids

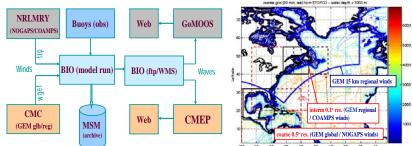




Conclusions: Extreme storm forecasting requires substantial innovation in terms of understanding the storms development. Model-data (observation) comparisons will improve predictions of winds and waves. Better forecasts will allow better preparation for storms that cause damage and will reduce the impact on areas that are ultimately affected.

Real Time Data & Products Flow

Mitigating Coastal Environmental Impacts



Uses CMC (Canadian Meteorological Centre) and FNMOC winds to drive waves. The following examples of wave products are available on websites: cmep-av.ocean.dal.ca, www.OpenIOOS.org and www.GoMOOS.org - Gulf of Maine Ocean Observing System.